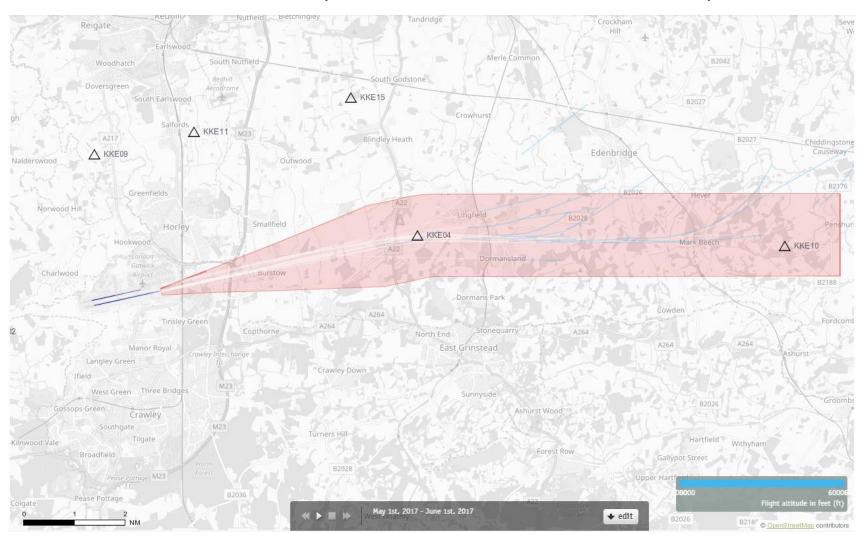
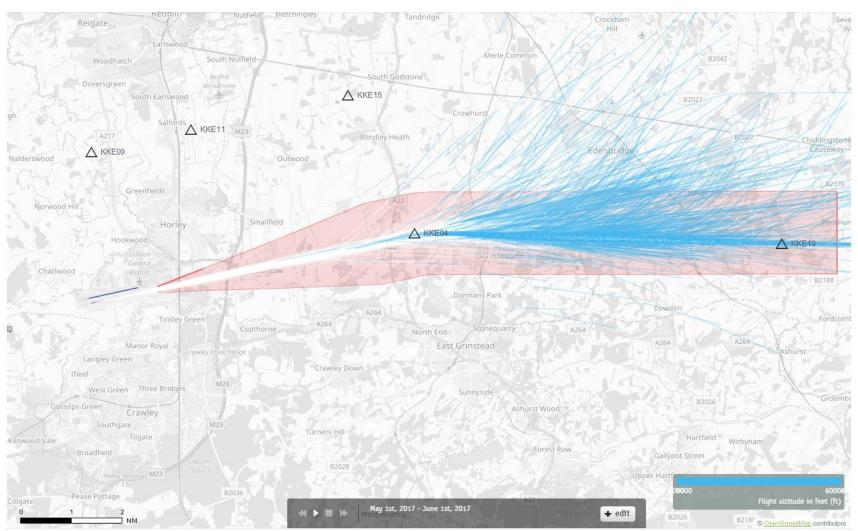
08CLACTON Route 5

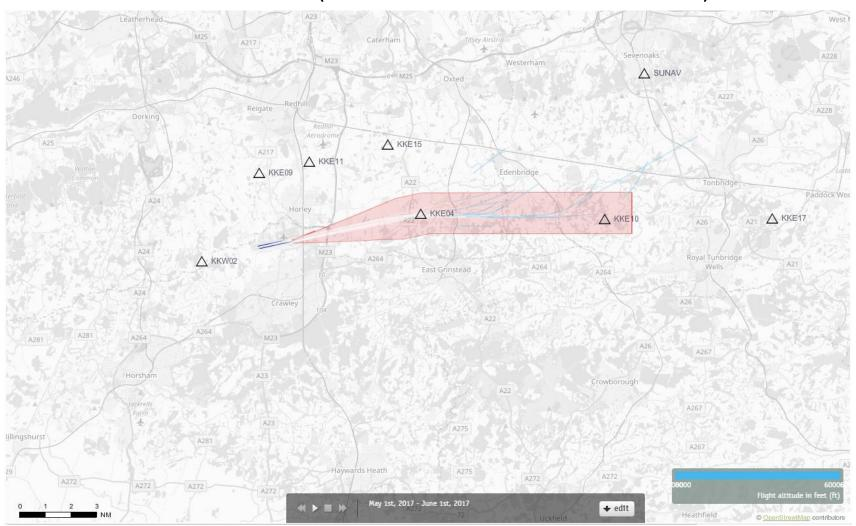
Altitude Bands

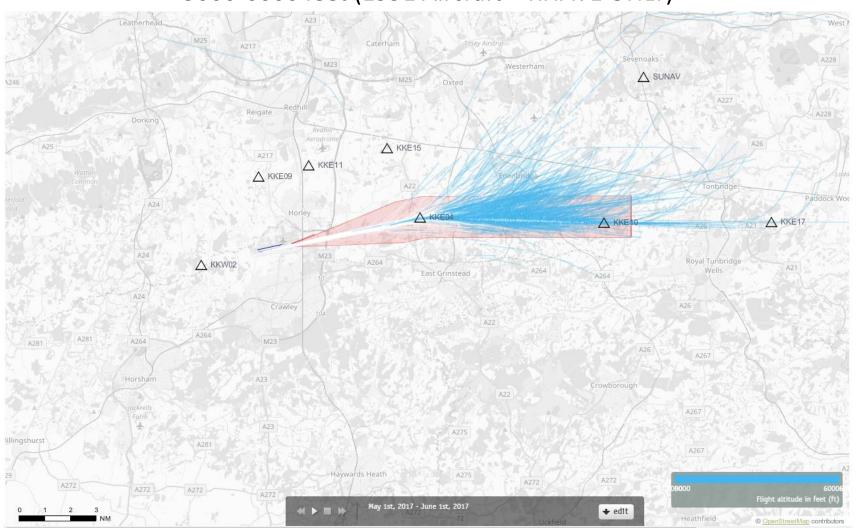
5000-6000ft

Post RNAV1 - Amendment











Blue plots show the points at which an aircraft was between 5000 and 6000ft altitude.



Blue plots show the points at which an aircraft was between 5000 and 6000ft altitude.

